

International Single Species Action Plan for the Conservation of the Slaty Egret

Egretta vinaceigula





Agreement on the Conservation of African-Eurasian Migratory Waterbirds (AEWA)

International Single Species Action Plan for the Conservation of the Slaty Egret

Egretta vinaceigula

AEWA Technical Series No. 43

May 2012

Prepared by BirdLife Botswana

with financial support from
The Federal Office for the Environment (FOEN) of the Swiss Confederation

and

The German Federal Ministry for the Environment, Nature Conservation and Nuclear Safety

Compiled by: Stephanie J. Tyler

BirdLife Botswana

Yew Tree Cottage, Lone Lane, Penallt, Monmouthshire NP25 4AJ, United Kingdom

Email for correspondence: steph_tyler2001@hotmail.com

List of contributors:

Bob Dowsett, Pete Hancock (BirdLife Botswana), Holger Kolberg (Ministry of Environment & Tourism, Namibia), Pete Leonard, Dr Howard Maimbo (Zambian Wildlife Authority), Zenzele Mpofu (Department of Wildlife & National Parks, Botswana), Michael Mills (BirdLife South Africa), Paul Kariuki Ndanganga (BirdLife International - Africa Partnership Secretariat), Faansie Peacock (BirdLife South Africa), Humbu Mafumo, W. Lutsch & N. Mbuyazi (Department of Environmental Affairs and Tourism, South Africa), Aristophanes Pontes (Ministry of Environment, Angola), Lucas Rutina (Department of Wildlife & National Parks, Botswana), Bob Stjernstedt (Zambian Ornithological Society), Joe Taylor (BirdLife International), Tendai Wachi (Zimbabwe Parks & Wildlife Management Authority), Tony Tree (BirdLife Zimbabwe), Sergey Dereliev (UNEP/AEWA Secretariat), Evelyn Moloko (UNEP/AEWA Secretariat).

Milestones in the production of the plan:

Stakeholder workshop: 3-5 March 2011, Maun, Botswana

First draft: May 2011, presented to the workshop participants

Second draft: July 2011, presented to the Range States and the AEWA Technical Committee Final draft: October 2011, presented to the 7th Meeting of the AEWA Standing Committee (26-27 November 2011, Bergen, Norway) and adopted by the 5th Session of the Meeting of the Parties to AEWA (14-18 May 2012, La Rochelle, France)

Geographical scope

This International Single Species Action Plan requires implementation in the following countries regularly supporting Slaty Egrets: Botswana, Namibia, South Africa, Zambia and Zimbabwe, as well as in Angola where the species might be resident.

Reviews: This International Single Species Action Plan should be reviewed and adopted every 10 years (first revision in 2022).

Recommended citation: Tyler, S.J. (compiler) 2012. International Single Species Action Plan for the Conservation of the Slaty Egret (Egretta vinaceigula). AEWA Technical Series No. 43. Bonn, Germany.

Photograph on the cover: Slaty Egret (*Egretta vinaceigula*) © RebeccaFieldPhotography.com

Disclaimer

The designation employed and the presentation of the material in this document do not imply the expression of any opinion whatsoever on the part of UNEP/AEWA concerning the legal status of any State, territory, city or area, or of its authorities, or concerning the delimitation of their frontiers and boundaries.

Contents

List of Acronyms	∠
Executive Summary	
1. Biological Assessment	
2. Threats	14
3. Policy and Legislation for Relevant Management	19
4. Framework for Action	21
5. References and the most Relevant Literature	28
Annex 1 Threats by Country	30
Annex 2 Breeding Sites	32
Annex 3 Important Sites in each Range State where Slaty Egrets Occur	34

List of Acronyms

AEWA Agreement on the Conservation of African-Eurasian Migratory Waterbirds

BLB BirdLife Botswana
BLZ BirdLife Zimbabwe

CBD Convention on Biological Diversity

CITES Convention on International Trade in Endangered Species of Wild Fauna and Flora

CMS Convention on the Conservation of Migratory Species of Wild Animals

DRC Democratic Republic of Congo

DWNP Department of Wildlife and National Parks in Botswana

EIA Environmental Impact Assessment

IBA Important Bird Area (BirdLife International Conservation Programme)

NGO Non-Governmental Organization

NP National Park
NR Nature Reserve

OKACOM The Permanent Okavango River Basin Water Commission
Ramsar The Convention on Wetlands, signed in Ramsar, Iran, in 1971

RDB Red Data Book (national)

SEIA Strategic Environmental Impact Assessment
SEIWG Slaty Egret International Working Group

WHC Convention concerning the Protection of the World Cultural and Natural Heritage, adopted

by United Nations Educational, Scientific and Cultural Organization (UNESCO) in 1972

ZAMCOM Zambezi Watercourse Commission
ZOS Zambian Ornithological Society

Executive Summary

The Slaty Egret (Egretta vinaceigula) is listed as Vulnerable in the IUCN Red List and BirdLife International, because of the species' small and restricted population in southern/central Africa.

The global population is now estimated to be between 3,000 and 5,000 individuals with most birds breeding in the core area, the Okavango Delta in Botswana and along the Chobe River in Botswana and Namibia. The Slaty Egret is probably dispersive from its core area and during extreme droughts may occasionally breed elsewhere if conditions there are suitable. There is no definite evidence of breeding in Zambia, but large flocks occur at some sites and recently fledged juveniles have been seen (P. Leonard, pers. comm.). Whether these are from the Botswana and Namibian breeding population or whether there is a separate Zambian breeding population is unknown. Breeding may possibly occur in the Kazungula Swamp in Zimbabwe and there is one recent breeding record in South Africa. Wandering or dispersing birds occasionally occur further south in Botswana and in South Africa. Recently the species has been found in Angola and Mozambique but its actual status in these countries is unknown. Slaty Egrets are confined to wetland edges. There is limited data on population trends, however, in some countries the species has declined or is believed to be declining, which may merely reflect changing climatic conditions from year-to-year, or on a longer time scale.

Principal threats affecting the species: In general, seasonal marshes are threatened by factors such as drainage (for cultivation), flood regulation and dams (as along the Kafue River in Zambia), catchment erosion, water abstraction for crops, alien vegetation, human disturbance and excessive trampling and grazing by livestock, cutting of reeds and other marsh vegetation for basketry, and thatching and fodder. In Botswana, a major threat to roost and nest sites is fire, which can destroy reeds. Trampling of reed-beds by Elephants (Loxodonta africana) and predation at some nest sites by African Fish Eagles (Haliaeetus vocifer) may also reduce productivity. Climate change is considered a threat in the long term.

The goal of this action plan is to improve the conservation status and knowledge base of the Slaty Egret within the next 10 years.

Objectives and top priority actions:

- 1. To gain better information on extent of range in all countries and on population size in different
- 2. To implement surveys to identify all breeding colonies in Botswana and possibly in Zimbabwe and Zambia, as well as key non-breeding sites in all range states;
- 3. To implement a study of breeding biology to assess productivity and factors limiting such;
- 4. To prevent or control development that would reduce the species' breeding habitat;
- 5. To implement EIA studies in the species habitats before any development takes place;
- 6. To initiate a study to determine movements of Slaty Egrets between range states, using radio transmitters on nestlings or full-grown birds;
- 7. To safeguard key wetlands through designation as reserves or protected areas;
- 8. To control disturbance and fires at breeding and roost sites; and
- 9. To prevent or control factors that reduce feeding efficiency and prey availability.

Emphasis for site conservation activities will primarily focus on countries with confirmed breeding colonies (Botswana and Namibia) with secondary emphasis on countries where breeding is suspected (Angola, Zambia and Zimbabwe) or where breeding occurs only occasionally (South Africa).

1. Biological Assessment

General Information

The Slaty Egret is a small slaty-blue egret with yellow legs and feet. It has a rufous throat patch. Immature birds have more extensive reddish streaks from the throat down the breast. In breeding plumage, adults have long head plumes and their feet become chrome yellow.

Because of its small range in central and southern Africa and a possibly declining population, it is listed as Vulnerable in the IUCN Red List, a status it has held since 1994 (BirdLife International 2011).

Taxonomy and biogeographic populations

The Slaty Egret (*Egretta vinaceigula*), also previously known as the Brown-throated or Red-throated Egret, belongs to the family Ardeidae (Order: Ciconiformes), which includes herons, tiger-herons, night-herons, bitterns and egrets. The Slaty Egret first became known to science on the basis of two specimens obtained in the 1870s by Thomas Ayres and housed in the collections of the British Museum (Natural History). Originally wrongly identified as juvenile Black Herons (Egrets [*E. ardesiaca*]), they were then shown to represent an unnamed species *Melanophoyx vinaceigula* (Sharpe 1895, Potchefstroom, Transvaal). In 1958, a third specimen was obtained by R.H.N. Smithers in the Caprivi Strip. The work by Benson *et al.* (1971) showed on morphological and ecological grounds, that the Slaty Egret was a separate species and not a colour phase of the Black Egret. Benson et al. believed that the Slaty Egret was found chiefly in the Chobe River system of northern Botswana although it is now known that the Okavango Delta holds a much larger population and that it occurs widely in Zambia. The Slaty Egret is monotypic (birds being similar morphologically throughout the range of the species).

Distribution throughout the annual cycle

Birds appear to breed following summers of high rainfall. In Botswana and Namibia the breeding season is from March to July. Birds move within the Delta according to the state of floods. They follow floodwater into newly inundated areas and also favour areas that are drying and where fish are concentrated. Therefore distribution varies throughout the year within the Okavango system and the Chobe River floodplain. Some birds, particularly dispersing immatures, may wander beyond the core breeding and feeding areas, especially outside the breeding season (non-breeding between October and January). At such times, they may appear in South Africa (particularly in the sub-tropical north-east, rarely in the arid west), in Mozambique (in the Zambezi Delta), and in other areas of Zimbabwe.

Habitat requirements

Slaty Egrets forage at the edges of wetlands or in shallow often vegetated water in pans, lagoons and rivers. They roost communally either in mixed species or single species roosts in reed-beds and in Water Figs on islands in lagoons.

Breeding sites in Botswana include reed (*Phragmites australis*) beds, Date Palm (*Phoenix reclinata*) thickets on islands in swamps, thickets of Water Figs (*Ficus verruculosa*) on islands in lagoons and flooded *Acacia* trees (Hancock et al. 2005). In Namibia, Hines (1992) found two colonies containing eggs and chicks in *Acacia kirkii* trees in temporary wetlands – inundated tree savanna in the Tsumkwe area of the Nyae Nyae Pans system in northern Namibia. There were 12 nests in 1989 and five in 1994. (For information on breeding sites see Annex 2).

The diet of the Slaty Egret comprises mainly fish, 5-10 cm in length, and larval and adult amphibians, but also occasionally dragonflies (Odonata) and molluscs (del Hoyo 1992, Milewski 1976, Matthews & McQuaid 1983). In the temporary wetlands of eastern Bushmanland, Namibia, where there are no fish, Slaty Egrets caught large tadpoles of African Bullfrog (*Pyxicephalus adspersus*) and aquatic insects. Adults regurgitate prey items whole for chicks. Pellets regurgitated by chicks contained only dragonfly larvae (*Libellulidae*) (Hines 1992). Observations in the Okavango Delta between 2004 and 2006 showed that they hunted mainly for small fish and frogs, but also took many aquatic invertebrates and their larvae (*Corixidae*) and also beetles (*Coleoptera*) (Hancock et al. 2005). They probably take any small prey item available on/in

mud or in shallow water. Slaty Egrets normally forage alone or in small groups of up to eight birds, rarely in groups of over 60 birds. One aggregation of 63 birds was observed on the Okavango floodplain. There is an association between foraging Slaty Egrets and Lechwe (Kobus leche) in the Okavango Delta, the birds favouring short vegetation where mammals have been grazing or where grasslands have become inundated after fires (Hancock et al. 2005).

Preferred foraging habitats in Botswana include seasonally inundated floodplains with shallow water and the muddy edges of lagoons that are drying out as well as temporarily inundated areas such as Lake Ngami. In early August 2004 as the lake was filling, 21 Slaty Egrets were observed feeding at the leading edge of the floodwater (pers. obs.). On the floodplain of the Okavango River, favoured feeding areas in November 2004 were the edges of cattle, Elephant and Hippopotamus tracks through well-vegetated drying channels and pools. In Namibia, Slaty Egrets particularly use small shallow pans which are well vegetated with grasses, sedges and floating macrophytes (Hines 1992).

Survival and productivity

Little is known about the survival and productivity of this species. Adults are likely to be long-lived as are other herons and egrets (20+ years). Breeding success can be affected by human interference, by predators, by fire and by poor floods (BirdLife International 2000, 2011). In Namibia, Hines (1992) found very heavy predation, probably by a juvenile African Fish Eagle. Most nests were predated causing nil breeding success. Ginn (1974) reported Fish Eagles raiding a heronry in Moremi Game Reserve in August 1974. On the Boro River breeding success of Slaty Egrets was low: c. 30% in 1988 and 1989, while all eggs were preyed upon in 1992, giving an overall success of c. 10% for the six years (Randall & Herremans 1994). As reported by Masterson (1971) during a trip to Botswana August/September 1970, Black Crake (Amaurornis flavirostra) were observed predating on Purple Heron (Ardea purpurea) eggs, making them another potential predator.

Population size and trends

Distribution by country

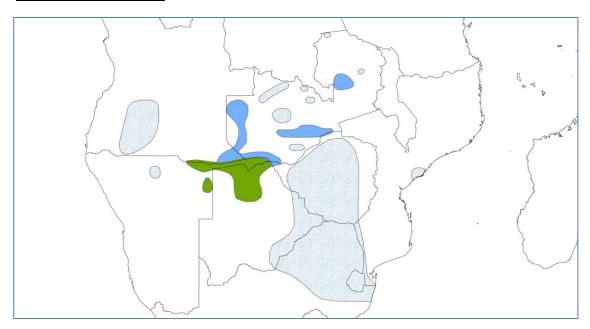


Figure: 1 Known or probable range states for the Slaty Egret. The dark grey areas indicate where it is resident and may sometimes breed, mid grey where it is occurs as a regular non-breeding visitor, and the light grey areas are where it is an occasional non-breeding visitor.

Table: 1 Countries where Slaty Egrets have bred or visited.

The central column indicates countries where breeding may possibly occur but has not yet been proven. Countries may be ticked in more than one column e.g. in South Africa there has been one recent breeding record but most birds there are non-breeding visitors.

Country	Breeding known	Possibly breeding	Non-breeding visitor
Angola			
Botswana	V		
Mozambique			
Namibia	V		V
South Africa	V		V
Zambia		V	V
Zimbabwe		√	V

The distribution of the Slaty Egret ranges from northern Botswana, notably the Okavango Delta and Linyanti/Chobe system in Botswana, the Caprivi Strip area of northern Namibia, through northwest Zimbabwe to wetlands in Zambia, such as the Kafue Flats and the Bangweulu Swamp. The species may also occur in Shaba Province of the Democratic Republic of Congo (DRC), but there is no confirmation of this. It has recently been sighted in adjacent eastern Angola. An increasingly reported non-breeding visitor to South Africa, where very small numbers may be resident and an isolated breeding attempt has been recorded. The estimated range of the species covers 67,000 km² (BirdLife International 2000). Collar et al. (1994) noted that it was nowhere common. However, in some areas of the Okavango Delta it is locally frequent and at times common. For example, over 120 Slaty Egrets were found at remaining pools on the drying floodplain of the Okavango River between Mohembo, Seronga and Eretsha from 26 November to 2 December 2004 and one concentration of 63 birds was noted in shallow floodwater (S.J. Tyler, pers. obs.).

Angola/DRC: The Slaty Egret was, until recently, not definitely known to occur in Angola, although it was considered very likely to occur in the south east and along the west southern edge. It may occur on the Angola/DRC border where there are extensive floodplains, but it has yet to be recorded (Richard Dean, in lit.) and was not listed by Pinto (1983). Dowsett (1993) noted that it was a species whose occurrence in Angola requires proof. It occurs on the floodplains at the Cuíto-Cubango River junction, on the border between Angola and Namibia (Hines 1992), and on the border between Angola and Botswana (Penry 1994) and may extend along river systems into extreme southern Cuando Cubango. It is also likely to occur in southeast Cuando Cubango along the Cuando River, as Beel (1992) found it close to the Angolan border on the Mashi River (= Cuando River) floodplain in Zambia.

Pedro van Pinto (pers. comm.) also noted that there were no records for Angola, but it is highly likely to occur in the southeast and east regions, as it has been regularly recorded in the Caprivi Strip, less than 50km from the Angolan border. It is a regular visitor at Liuwa Plain National Park in Zambia, again 50km from the Angolan border, and one can find very similar habitat on the Angolan side. He stressed that it was also important to note that these regions of Angola (east and southeast) are extremely remote, frequently of almost impossible access and virtually unstudied. Even during the colonial days, this region was known as "terras do fim do mundo" (lands of the end of the world). Given the available data, he reported that he would be surprised if Slaty Egrets were not frequent visitors to this region.

Finally, Mills et al. (2010) found four specimens in the Lubango Bird Skin Collection in Angola; these, the first definite records from Angola, had been wrongly labelled as Black Egrets and had been collected in June 1968 close to the Cunene River.

In the DRC there is still no evidence of Slaty Egrets, but it is likely that some occur there.

Botswana: It occurs widely in the Linyanti/Chobe system and throughout the Okavango Delta. At the southern edge of the Okavango Delta birds often move down onto the Thamalakane and Boteti Rivers when these hold water and have developed emergent vegetation. The distribution in the Okavango Delta is wellknown and is based on hundreds of sightings (with GPS coordinates) particularly from work carried out in 2004 for the Okavango Delta Management Plan (Hancock et al. 2005). Although distributed throughout the Delta, the pattern of distribution changes according to the season and state of the floodwater (Hancock et al. 2005).

Wandering birds have turned up at a few other places: two were seen at Mwaku and Tale Pans, north of Lake Ngami in early 2000 (Mark Muller, pers. comm.), one at Nxai Pan on 5 December 1988 (R & V Lovett, in Brewster & Tyler 1999), one at Phakalane sewage ponds for two months from late October to late December 1999 (Brewster & Tyler 2000a) and one in the northern Makgadikgadi Pans system in 2009 (R. Randall, pers. comm.). When Lake Ngami fills, Slaty Egrets turn up there as they did in August 1989 and again in August 2004 when about 20 were noted at the leading edge.

Malawi: Although there are several claims for Slaty Egrets in Malawi (e.g. on the lower Shire River), none of these have been confirmed (Bob Medland, in litt.).

Mozambique: Whilst recorded by Ginn et al. (1989) for the Zambezi Delta, Slaty Egrets were not seen in this delta by fieldworkers such as Bob Douthwaite, Richard Beilfuss and other observers from the International Crane Federation and from Mozambique; Carlos Bentos (pers. comm.) surveyed the Zambezi Delta fairly intensively for about eight or nine years up to 1994 and did not observe any Slaty Egrets.

BirdLife International (2000) noted that it wandered to the delta when not breeding, but Parker (2001) did not mention Slaty Egret as occurring in the Zambezi Delta Important Bird Area. Parker (in litt. 2004) knew of no credible records for Slaty Egrets in Mozambique and he regarded its presence in Mozambique as unconfirmed.

However, Parker (2010) then reported confirmation of several sightings of single Slaty Egrets between 2003 and 2005 near Marromeu in the Zambezi River Delta by various observers and he now considers that the species is at least an occasional non-breeding visitor to central Mozambique.

<u>Namibia</u>: The population in Namibia is estimated as 300 birds (Simmons & Brown, in prep.) but could be as high as 600 (H. Kolberg, pers. comm.). Slaty Egrets occur in the Caprivi Strip on the Namibian side of the Linyanti/Chobe System and along the Okavango River upriver from Mohembo in Bwabwata National Park (including the former Mahango Game Reserve). When ephemeral pans in the Nyae Nyae system fill with rain, Slaty Egrets sometimes move in to breed in the Tsumkwe area (Hines 1992). Occasionally birds turn up elsewhere as at Daan Viljoen reserve near Windhoek in February 2008 and also recently at Etosha Pans.

In the former Mahango Game Reserve January counts along the Okavango generally produce only one or two birds (one in 1993, 1995 and 1999, two in 2001), whilst winter counts in July/August at Mahango have included one in 1991, four in 1997, eleven in 2000, two in 2001 (at Shamvura) and six in both 2002 and 2003 (Mark Paxton & Linda Sheehan, pers. comm.). Usually single birds are encountered, sometimes groups of three to four birds all keeping their distance from one another.

In the Caprivi along the Chobe River 15 Slaty Egrets were counted in September 1998 (Mark Paxton & Linda Sheehan, pers. comm.). Simmons & Brown (in prep.) noted nine birds in 23 km of the river and estimated that along the 100 km of the Chobe in Namibia there might be 40 birds.

The Namibian population could be the same as the Botswana population birds moving up and down the Okavango River and along the Chobe/Linyanti River.

South Africa: The species is regularly recorded in South Africa, but overall, it is sparse in occurrence. It has been recorded in every month of the year, with peak numbers from November to February, coinciding with peak floods in north-eastern South Africa. Numbers vary from one to eight individuals per year, with a marked increase in reporting rates since 1999 up to present. Most records are believed to pertain to non-breeding wanderers or dispersing immatures, with only one confirmed but unsuccessful breeding attempt recorded at Nylsvley Nature Reserve (Tarboton 1996). The majority of South African records are concentrated in the north-east, with core distribution centres on the Highveld wetlands around Johannesburg, and in temporarily inundated pans, river floodplains and farm dams in the Bushveld north of Pretoria (partly attributable to increased observation by birdwatchers in this populated part of the country). Additionally, individuals have been recorded on the Limpopo River, in Kruger National Park, in the northern KwaZulu-Natal reserves, in Seekoeivlei wetland of the eastern Free State, and in atypical habitat in Kgalagadi Transfrontier Park and near Niewoudtville in the Northern Cape.

Zambia: Some years, the species occurs in the Barotse floodplain, Liuwa Plain, Kafue Flats, Bangweulu swamps and Simungoma on the Zambezi floodplain. Seasonal movements have been shown by Aspinall (1989). Although there are no breeding records, Pete Leonard suspected that they may now be breeding at Lochinvar, as a short-billed juvenile was seen there in 1997. Some 21 birds were seen there in January 2003 by Carl Beel and about 100 birds were at Liuwa National Park in June 2003; these included 54 in one flock (Demey 2003). Bob Douthwaite (pers. comm.) has had no recent sight records from the Kafue Flats, but some birds were seen there by Richard Beilfuss (pers. comm.) during crane surveys. The estimated Zambian population ranges from a few hundred (Bob Dowsett) to 500-1000 birds (Pete Leonard, in BirdLife International 2000).

Zimbabwe: The species is sparse and uncommon in Zimbabwe although a very small population appears to be resident in the Kazungula Swamp in the extreme west of the country, bordering on Botswana. Between 1978 and 2005 there were 33 records of the species in Zimbabwe, mainly of single birds, but occasionally of up to four individuals. Eleven records come from the Kazungula to the Victoria Falls area of the Zambezi River, but most are from Mashonaland, particularly the two dams on the Manyame River, Lake Chivero (Lake McIlwaine) and Lake Manyame (Darwendale Dam/Lake Robertson) built in 1973 (see MacCallum 1990). These dams have attracted 14 records. The first record in Zimbabwe was of a bird at Rainham Dam close to Harare in 1978 with another record 10 years later from this dam. Occasional Slaty Egrets wander

into other areas of the Mashonaland Highveld Zimbabwe when non-breeding; four records come from Ngamo Pan in Hwange National Park, one from Kazuma Pan on the Botswana/Zimbabwe border south of Kazungula and one bird was seen on the middle Zambezi River in the north.

In the Kazungula to Victoria Falls area of the Zambezi River where Slaty Egrets may breed, sightings were recorded in all months except February, but mostly from March and April and from August to November. Up to four birds were seen there from March to May 1987. Mashonaland records are mainly from October to April with single sightings in May, June and September.

For important sites in each country see Annex 3.

Population size and trends are poorly understood, because of the dispersed nature of this species in often inaccessible floodplains. Table 2 (see p.12) provides some estimates from casual records and from a concerted effort in 2004/2005 to visit as many areas of the Okavango Delta as possible and to carry out coordinated counts at a sample of roosts. The lack of good historical data and of more recent data from most range states makes it difficult to assess any real trends.

Table 2: Population Size and Trend by Country

Country	Breeding numbers	Quality	Year(s) of the estimate	Breeding population trend in the last 10 years (or 3 generations)	Quality	Maximum size of migrating or non breeding populations in the last 10 years (or 3 generations)	Quality	Year(s) of the estimate
Botswana	up to 500 pairs	N/A	1990s 1988-89	Unknown	1	Est. 2,000-3,000	Good (Estimate)	2005
Namibia	?	-	-	Unknown	-	300	Good (Estimate)	2005/6
South Africa	3-5 in years of good rainfall	N/A	N/A	None known	-	3-25	Medium (Inferred)	2000-2010
Zambia	?	-	-	None known	-	200-300 to 500- 1,000	Medium (Estimate)	2005
Zimbabwe	unknown	N/A	N/A	-	-	? <20	Medium (Inferred)	-
Angola	0	N/A	N/A	-	-	?	-	
Mozambique	0	N/A	N/A	-	-	1-2	Poor (Suspected)	2010
Overall	-	-	•		-	ca. 4,000	Good/ Medium (estimated)	around 2005

Quality: Good (Observed) = based on reliable or representative quantitative data derived from complete counts or comprehensive measurements.

Good (Estimated) = based on reliable or representative quantitative data derived from sampling or interpolation.

Medium (Estimated) = based on incomplete quantitative data derived from sampling or interpolation.

Medium (Inferred) = based on incomplete or poor quantitative data derived from indirect evidence.

Poor (Suspected) = based on no quantitative data, but guesses derived from circumstantial evidence.

Breeding records in Botswana

Despite the size of the Okavango Delta, few breeding colonies containing a mix of herons, egrets, storks or pelicans, have been recorded. The best known mixed heronries are in the Moremi Game Reserve on the Maunachira River, viz. Xakanaxa, Gadikwe and Gcobega lagoons (Cooper 1969, Masterson 1971, Fothergill 1982, Gaosafelwe et al. 1997, Tyler et al. 2002, Tyler & Hancock 2006). Other heronries have been found at Xhamu Lediba at the bottom of the Panhandle (Patterson 1976, Newman 1985), on the Boro River near Xaxaba (Randall & Herremans 1994) and by the Okavango River below Shakawe (Pryce et al. 2004).

Slaty Egrets have been found in only one of these mixed heronries although D. Skinner recorded Slaty Egrets breeding with other species in 1980/81; unfortunately no further details are provided (Anon 1981). Generally it seems that Slaty Egrets nest earlier than other herons and egrets and nest in single species colonies or with Rufous-bellied Herons. Eleven Slaty Egret breeding colonies are known in Botswana - one in the Chobe area and the rest in the Okavango Delta. Some are no longer occupied, such as the large one on the upper Boro in reeds, but seven small active Slaty Egret breeding colonies have been found in the Okavango Delta since 2000 (see Annex 2). These have mainly been single species colonies in reeds or in palm thickets.

2. Threats

General overview

The Slaty Egret population may be declining due to a number of threats, but there remains a general lack of key knowledge on the species. Particular gaps in knowledge relate to population size and trends, breeding sites, breeding biology, productivity and survival and the relative significance of threats in different range states.

The main threats include:

- 1) Loss of and degradation of wetlands especially seasonal marshes due to drainage for agriculture, flood regulation and dams for hydropower generation and water abstraction.
- 2) Reduced feeding opportunities through reduction in prey from overfishing and reduced visibility due to catchment erosion and resulting siltation, to eutrophication and due to alien vegetation.
- 3) Reduced productivity due to various forms of human disturbance including fire.
- 4) Lack of protection and management of key sites in some range states.

Other (minor) threats include:

- 1) Trampling of reed beds by Elephants (*Loxodonta africana*) and predation at some nest sites by African Fish Eagles (*Haliaeetus vocifer*) may also reduce productivity.
- 2) The use of insecticides for control of insect 'pests' such as Tsetse-fly (*Glossina sp.*) and Mosquitoes (*Anopheles sp.*) might also adversely affect food availability.

Importance: High

3) Climate change is considered a threat in the long term.

1. Loss of and degradation of wetlands

Drainage of floodplains and other wetlands for agriculture is occurring throughout the species' range, particularly in Namibia, thereby reducing foraging areas for Slaty Egrets. An example is the cultivation of the shallow Lake Liambezi in the Chobe floodplain.

Dams can have major impacts on wetlands, if they reduce the extent of seasonal flooding downstream. A proposed dam on the Okavango River in Namibia upriver from the Botswana border was recently opposed because of concerns about effects downriver. Other proposals of similar concern have included siphoning off water from the Okavango River in Namibia to pipe to Windhoek. Again the major concern was about a reduction in the volume of water reaching the permanent swamps and seasonal floodplains of the Okavango Delta.

Not all dams are necessarily damaging. The impoundments might retain water throughout the year in areas which otherwise at times would be dry. For example, dams on the Manyame River in Zimbabwe, such as Lake Manyame (8100ha), Chivero (2364ha), Seke Dam (109ha) and Harvara Dam (215ha), afford foraging habitat for visiting Slaty Egrets. Even sewage lagoons might attract feeding egrets as at Phakalane Sewage Ponds near Gaborone in Botswana.

The extent of flooding over the seasonal floodplains of the Okavango Delta and the Chobe/Linyanti system on the Botswana/Namibian border is extremely variable and depends, to a large extent, on the amount of rain falling in the Angolan highlands. However, there is also a cyclical pattern that may occur over a 70-80 year period with a series of years of low flows followed by a series of years with high flows. The Okavango Delta and Chobe/Linyanti system are presently experiencing high flows and extensive flooding with water extending further south from the delta along the Boteti River, Lake Ngami again being full and the Savuti Channel in Chobe National Park once again flowing. Although anthropogenic activities have little or no impact on these cyclical changes, any water abstraction from the Okavango River in Angola and Namibia could have severe consequences in the drier years.

Importance: High

Importance: Medium

2. Lack of protection of key sites and their management

Not all the known breeding sites within Botswana are legally safeguarded, nor is the occasional breeding site in Nyae Nyae Pans in Namibia.

In Zimbabwe in the Kazungula area where breeding of the Slaty Egret is suspected, part of the area is currently not designated as a protected area. The Kazungula swamp is a unique wetland on the confluence of the Zambezi and Chobe rivers offering huge potential for the breeding of the Slaty Egret. It consists of flood plains and vegetated swamps which are seasonal due to changes in the water regimes along the major rivers. The area further downstream along the Zambezi River around Victoria Falls, the species range is within a protected area namely the Zambezi National Park and in the Victoria Falls, a World Heritage Site. Initiatives to manage and conserve wildlife species in this area have further been enhanced through the development of the KAZA trans-frontier initiative by the four countries namely Zimbabwe, Botswana, Namibia and Angola that recently signed the Treaty.

Kazuma Pan is situated in North West Zimbabwe between Kazungula and Hwange National Park and is 31,300ha in extent. The pan is an unusual enclave of the savannah predominated with large seasonal pans in the South West, a key habitat for migratory water birds including the Slaty Egret. The Kazuma Pan is situated in a protected area within the Hwange-Matetsi-Victoria Falls complex.

The Ngamo Pan, another wetland where there are four records of the Slaty Egret is situated in North West Matabeland within the Tiolotjo Rural District Council. The area lies outside the protected area but very close to the Hwange National Park. The site is located with an area managed by local communities. The Ngamo Pan is characterized by a vast complex of seasonal water holes and has a permanently wet centrally located pan situated amidst a grassy plain. During the rainy season, (December to March), the area becomes inundated with water and covered by tall lush grass (Cyadon dactylon) becoming a suitable habitat for the Slaty Egret. In May 2010, the wet season resulted in the formation of 20 discrete water holes ranging in size from 1ha to tens of square kilometres creating ideal habitat conditions for the Slaty Egrets.

Protection and sympathetic management of wetlands in the Slaty Egret's range would help address some local threats.

3. Reduced feeding opportunities

A reduction in prey and any reduction in visibility of prey could have severe consequences for Slaty Egrets. As much of the species' diet by weight and number comprises fish, over-fishing by local communities is of concern. On the Okavango River in Botswana fine mesh nets were introduced in the 1980s and have caused declines in Tilapia and other fish, especially where nets are set at the mouths of small channels. With a reduction in fish stocks in the Delta, some fishermen are now targeting Lake Ngami. Sport fishing is commonplace on the Okavango River, but many sport fishermen now release any Tiger Fish they catch.

In Angola, Namibia and in other range states, there is much cultivation of land immediately adjacent to watercourses. This can result in increased sedimentation as well as fertiliser or pesticide run-off. Increased sedimentation may reduce the visibility of the water for foraging Slaty Egrets as well as impacting on benthic invertebrates. Fertiliser run-off may cause algal blooms, again reducing visibility whilst pesticides may reduce the availability of prey.

Two South American species of aquatic plant from tropical and sub-tropical regions have invaded waterways and lakes in parts of Africa. They both have the potential to cause loss of biodiversity and reduce the available prey for Slaty Egrets.

Common Water Hyacinth (Eichhornia crassipes) is one of seven species of water hyacinth in the genus Eichhornia. It is a free-floating perennial that is very fast-growing; it spreads by stolons that break off into new plants and by seed which is produced in abundance and can be viable for 30 years. Water Hyacinth appeared in Lake Victoria in the 1980s and spread prolifically up to 1998. It was reduced by control methods

until 2001 but has resurged in some places. It now occurs in Zimbabwe and Zambia. It has many adverse effects as it can smother aquatic life by de-oxygenating water and it reduces nutrients available for young fish

Lake Chivero in Zimbabwe where several records of individual sightings of the Slaty Egret exist is severely infested by the common water hyacinth. The surface area of the lake covered by the weed varies from year to year. In the early 1980s, the weed covered approximately 25% of the lake. Trials undertaken to eradicate the weed through use of herbicides were discontinued due to the adverse effects of use of herbicides on ecosystems. Despite the use of mechanical methods to remove the weed, it covered approximately 20% of the lake's surface area. Biological control through the use of weevils (*Neochetina* spp) was introduced in the 1990s. Several physical barriers were also erected along the Manyame River system upstream after the weed had covered approximately 35% of the lake. Mechanical and biological removal resulted in a drastic reduction in surface area covered by the weed with only 4% by 1997. The proliferation of water hyacinth in the lakes of the Manyame catchment of Zimbabwe adversely affects prey availibity for the Slaty Egret.

An introduced alien water fern (*Azolla sp.*) is quite extensive on quiet backwaters of the middle Zambezi River in Zimbabwe and may have a similar effect.

The Water Fern, Giant Salvinia or Kariba Weed (*Salvinia molesta*) is native to SE Brazil, but has been introduced to many other countries including Africa. It covers the surface of water bodies forming a floating mat that blocks out sunlight needed by other aquatic plants and algae to photosynthesise and oxygenate the water. When the Water Fern dies and decays it uses more oxygen to the detriment of other aquatic life. It forms such a dense mat that it can kill plants, insects and fish trapped beneath. It occurs widely in Zimbabwe and in the Okavango Delta in Botswana. In Lake Kariba, in Zimbabwe, where the weed has been eradicated, the waters became oligotrophic, hence there are not enough nutrients to help in the proliferation of the weed. Control methods have been locally successful, the main control agent being an introduced weevil (*Cyrtobagouus salviniae*). Controls on the movement of boats and fishing gear between waters also limit its spread.

By reducing biodiversity in wetlands and carpeting the water surface, these alien invasive plants are very likely to have an adverse impact on Slaty Egrets through reducing the birds' food supply and affecting the visibility of its prey.

4. Reduced productivity through disturbance and fire Importance: Medium

Although data is limited, the disturbance of breeding sites in the Okavango Delta by fishermen and by people from local communities collecting reeds or palm leaves may cause problems locally. Fire is a major problem in the Delta in the dry season, some fires being the result of lightning strikes but others deliberately started. Fire may spread through breeding colonies especially those in reed beds. Indeed the site of a major breeding colony in the 1990s was destroyed by fire. Whilst reed beds will generally recover if water is not a limiting factor, in drier periods this may not be the case. Moreover, Slaty Egrets prefer well-established reed beds with a tangle of old reeds and other vegetation and these cannot quickly be replaced. Slaty Egrets usually roost in reed beds along with other egret species so the loss of or damage to reed beds could restrict roosting opportunities too.

The threats facing the Slaty Egret are analysed in detail using problem trees (see pp 17 and 18).

A full list of threats at national and biogeographical level is given in Annex 1 (p. 31).

The Problem Trees created at the Slaty Egret Workshop in Maun are given below. The first problem tree shows factors believed to be causing population declines or limited population size. The second shows gaps in our knowledge.

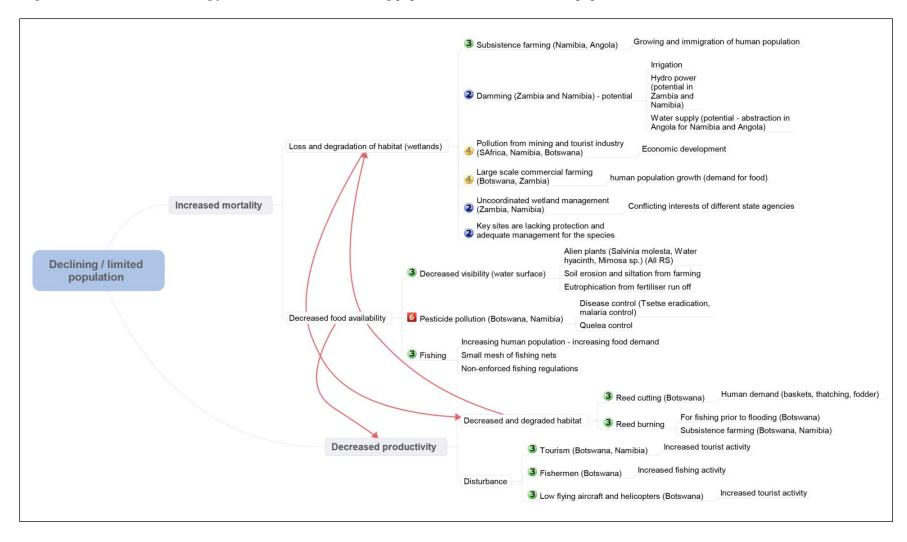
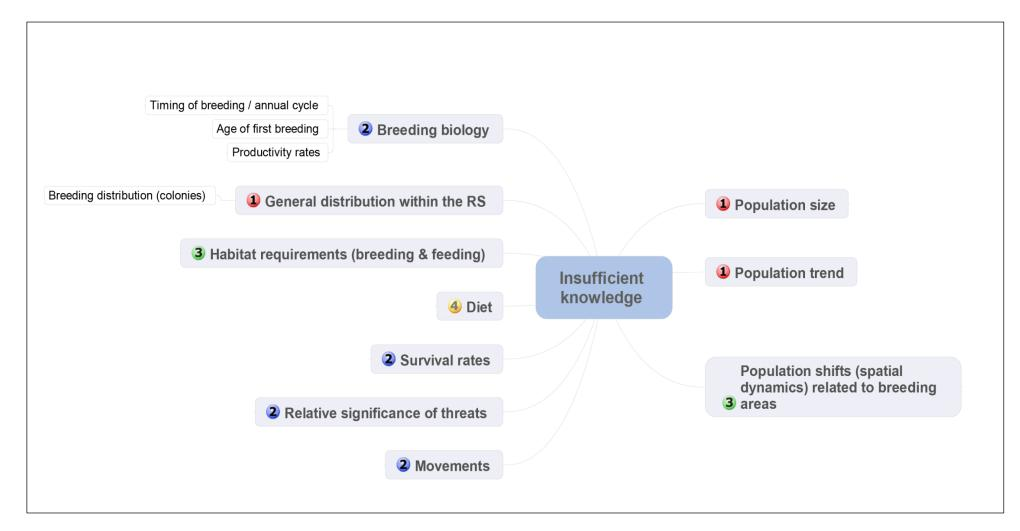


Figure 2: Problem Tree showing factors believed to be causing population declines or limited population size

Importance: critical~(1), high~(2), medium~(3), low~(4), local~(5), unknown~(6). The~importance~of~each~threat~is~given~for~the~global~population.

Figure 3: Problem Tree showing gaps in knowledge



Importance: critical (1), high (2), medium (3), low (4), local (5), unknown (6). The importance of each threat is given for the global population.

3. Policies and Legislation Relevant for Management

The countries where Slaty Egrets occur have all signed up to international conservation conventions or agreements, however, South Africa and Zimbabwe are the only countries, which are currently Parties to the African-Eurasian Waterbird Agreement (see Table 3.1).

Table 3.1: Membership of range states in International Conservation Conventions and Agreements

Country	AEWA	CBD	CMS	CITES	Ramsar	WHC
Angola		X				X
Botswana		X		X	X	X
Namibia		X		X	X	X
South Africa	X	X	X	X	X	X
Zambia		X		X	X	X
Zimbabwe	X	X	X	X	X	X

Slaty Egrets are only listed by Namibia and Botswana in their national Red Data Books and although in most range states they receive general protection along with many other species, few countries have given the species specific legal protection (see Table 3.2 below). Apart from attention given to Slaty Egret in the Okavango Delta Management Plan, as a result of the site's Ramsar status, no range state has developed an action plan for the species, and monitoring of Slaty Egrets is very ad hoc, with birds mainly being seen incidentally during biannual waterbird counts. Apart from the Okavango Delta and the Caprivi Strip, there have been few attempts to determine the species' population size.

Table 3.2: National policies, legislation and ongoing activities

Country	Status in National Red Data Book (RDB)	Legal status and responsible authority	National Action Plan	Monitoring programme
Angola	· · · · · · · · · · · · · · · · · · ·	No legal status (Ministry of Environment)	None	None
Botswana	Included in RDB list	Protected species under Wildlife Conservation & National Parks Act 28 of 1992 (Ministry of Environment, Wildlife & Tourism)	Plan for Okavango Delta in Ramsar Management Plan 2006; a Slaty Egret working group existed in 2004 and 2005	Biannual waterbird counts at a sample of sites; occasional coordinated roost counts; sporadic visits to heronries
Namibia	Included in RDB list	Protected species under Nature Conservation Ordinance No.4 of 1975 (Ministry of Environment & Tourism)	None	Biannual waterbird counts, but no recent cover of key sites
South Africa	Mentioned in an appendix of the Eskom RDB for South Africa, Lesotho and Swaziland ¹	No protection status	None	Biannual waterbird counts
Zambia	RDB in preparation	Protected species under Zambia Wildlife Act (Zambia Wildlife Authority)	None	Biannual waterbird counts
Zimbabwe	Legislative review of the List of Specially Protected Birds in Zimbabwe is currently on-	Parks and Wildlife Act; Chapter 20:14 as amended in 2001 (Parks and Wildlife Management Authority)	Action Plan for Important Bird Areas	Biannual waterbird counts
	going	Environmental Management Act; Chapter 20:27 (Environmental Management Agency) Forest Act; Chapter 19:05 (Forestry Commission) Various Policies and Statutory Instruments promoting conservation of the species range exist (Government Agencies)	Mana Pools National Parks – General Management Plan for 2010 for the Mid-Zambezi Area	

¹ This species is mentioned in an appendix of the Eskom RDB for South Africa, Lesotho and Swaziland, under the heading "Globally threatened peripheral species - no evidence yet exists for persistent established populations". Thus it is "not viewed as Threatened or Near-Threatened in South Africa, but requires monitoring for other reasons".

4. Framework for Action

Goal

Downgrade the species/population from the globally threatened categories in the IUCN Red List and remove the species from AEWA Column A, Category 1.

Purpose

Improve the current conservation status and knowledge base of the Slaty Egret within the next 10 years.

Overall aims are to prevent further habitat loss and degradation caused by human activities in areas of importance for the species, to ensure adequate food availability and accessibility, to avoid disturbance to breeding sites and to fill the most significant knowledge gaps.

Objectives

Four objectives have been outlined:

Objective 1: To prevent further habitat loss and degradation caused by human activities in areas of importance for the species

Objective 2: To ensure adequate food availability and access

Objective 3: To avoid disturbance at all breeding colonies

Objective 4: To fill most significant gaps in knowledge

Table 4.1: Results, indicators and means of verification

Results (following Objectives 1-4)	Indicators	Means of verification
Result 1.1 : No detrimental dam constructions are implemented within the catchments of sites of importance for the species	Input into EIAs/SEAs; Ensure Slaty Egret requirements are included in OKACOM and ZAMCOM plans for hydrological constructions	Satellite images or aerial surveys of rivers; inspection of EIAs/SEAs for potentially damaging projects; views sought of OKACOM and ZAMCOM
Result 1.2 : Wetland management in each range state is undertaken in a coordinated way	Active national consultative Wetland Working Groups/Forums (inter-agency bodies)	Government reports on new inter-agency wetland working groups
Result 1.3: All key sites are protected and adequately managed for the species	Breeding and other key sites protected; Slaty Egret requirements and local community engagement included in site management plans	Analysis of site management plans
Result 1.4 : Impacts of subsistence farming on the species' habitat within key sites are minimized	Local community members involved in conservation of key sites; increased frequency of land use law enforcement activities per year	Satellite images or aerial photography of habitats
Result 1.5 : Reed beds used as breeding and roosting sites are not burned or harvested	Inclusion of breeding and roosting site safeguard measures in site management plans; populations and trends determined	Satellite imagery and on ground surveys of extent of resource
Result 2.1 : Access to food is not limited by poor visibility at the water surface or by poor water clarity	Coverage/extent of removal/control of alien aquatic weeds. Frequency of land use law enforcement activities per year to prevent erosion, siltation, fertilizer runoff etc. Access to food not limited	Aerial surveys of watercourses
Result 2.2 : Food supply is sufficient to maintain a stable or increasing population of Slaty Egrets	Revised (improved) fisheries regulations in Botswana. Increased frequency of fisheries regulation enforcement and community engagement activities per year. Sufficient food for Slaty Egrets	Fish population trends produced by Fisheries Department; number of fishery enforcements and outcome of questionnaires put to local fishing communities about fish stocks
Result 3.1: Breeding colonies are not disturbed by tourists, fishermen or local villages	Agreements in plans and with local communities to avoid human disturbance during the presence of species at breeding colonies other than managed visits	National reports to appropriate government departments, NGOs and to AEWA on counts at breeding colonies and analysis of trends in breeding numbers
Results 4.1 : Population size and trend are determined on a triennial basis as a result of extensive coordinated	Roost counts conducted at as many sites as possible every three years	Reports to appropriate government departments, NGOs and to AEWA

Results (following Objectives 1-4)	Indicators	Means of verification
field surveys		
Result 4.2: Extent of the species' breeding and non- breeding distribution in each range state are established with a focus on identifying all breeding localities and monitoring these regularly	Collation of all sightings; special surveys carried out in all range states through the year and efforts made to find breeding colonies	Regional analysis of bird numbers and reports to appropriate government departments, NGOs and to AEWA
Result 4.3 : The species' movement patterns are determined through the use of remote tracking	Research outputs of scientific investigations - movement patterns understood	Resulting paper(s)
Result 4.4 : The species' breeding biology is described more fully through intensive field studies	Research outputs of scientific investigations - breeding biology fully understood	Resulting paper(s)
Result 4.5 : Age-specific survival rates are established through intensive field studies	Research outputs of scientific investigations	Resulting paper(s)
Result 4.6 : The species' critical threats are determined through scientific research	Research outputs of scientific investigations	Resulting paper(s)

Table 4.2: Actions, following the results in Table 4.1: their priority, time scale and lead organizations. (Time Scale: Immediate -1 year, Short -3 years, Medium -5 years, Long -10 years)

Result	Action	Priority	Time Scale	Lead organization
Objective 1. Prevent further	habitat loss and degradation caused by huma	n activities in ai	reas of importance for	r the species
Result 1.1: No detrimental dam constructions are implemented within the	1.1.1 Monitor through ¹ OKACOM and ² ZAMCOM plans for hydrological constructions	Essential	Ongoing	Wildlife Departments or other appropriate agency
catchments of sites of importance for the species	1.1.2 Ensure that SEAs/EIAs carried out for proposals for damming take full account of the impact on the Slaty Egret and its habitat	Essential	As necessary	Wildlife Departments or other appropriate agency
	1.1.3 Develop and implement an advocacy plan	Essential	As necessary	Wildlife Departments or other appropriate agency
Result 1.2: Wetland management in each range state is undertaken in a coordinated way	1.2.1 Lobby for establishment of an interagency body to undertake integrated wetland management in the country (Zambia and Namibia)	Essential	Immediate	Wildlife Departments or other appropriate agency
Result 1.3: All key sites are protected and adequately managed for the species	1.3.1 Designate all unprotected known key breeding sites as protected under the national legislation	High	Ongoing	Government agencies and Conservation NGOs
	1.3.2 Designate as protected all key sites to be identified as such	High	Ongoing	Government agencies and Conservation NGOs
	1.3.3 Develop and implement management plans for those key sites with no plan at present, taking full account of the needs of Slaty Egrets	High	Short/Ongoing	Wildlife Departments or other appropriate agency
	1.3.4 Existing management plans for key sites should take full account of the needs of Slaty Egrets	High	Short	Wildlife Departments or other appropriate agency
	1.3.5 Involve local community groups in the conservation of key sites	High	Short/Ongoing	Wildlife Departments or other appropriate agency and Conservation NGOs

Result	Action	Priority	Time Scale	Lead organization
Result 1.4: Impacts of	1.4.1 Enforce existing legislation on land use at water bodies and water courses	High/Medium	Ongoing	Wildlife Departments or other appropriate
subsistence farming on the species' habitat within key	(Angola and Namibia)			agency e.g. Ministry of Agriculture and NGOs in Angola and Namibia
sites are minimized				
	1.4.2 Involve local community groups in the conservation of key sites	High	Short/Ongoing	Wildlife Departments or other appropriate agency and Conservation NGOs – all range states
Result 1.5: Reed-beds used as breeding and roosting sites are not burned or harvested	1.5.1 Ensure the issues are addressed in management plans	High	Short/Ongoing	Wildlife Departments or other appropriate agency in all range states, especially Botswana
	1.5.2 Involve local community groups in the conservation of key sites	High	Short/Ongoing	Wildlife Departments or other appropriate agency and Conservation NGOs in all range states
	1.5.3 Implement a fire control strategy	High	Ongoing	Government agencies in all range states
Objective 2. Ensure adequate	e food availability and access			
Result 2.1: Access to food is not limited by poor visibility	2.1.1 Continue alien aquatic weed control in Slaty Egret key sites as a matter of priority	Medium	Ongoing	Wildlife Departments or other appropriate agency in Botswana, Zambia and Zimbabwe
at the water surface or by poor water clarity	2.1.2 Start control measures at key sites where there is no control at present, where feasible	Medium	Ongoing	Wildlife Departments or other appropriate agency in Namibia and Angola
	2.1.3 Enforce existing legislation on land use by water bodies and watercourses to prevent erosion, siltation and fertilizer runoff	High	Medium/Ongoing	Agriculture Departments or other appropriate agency
	2.1.4 Ensure management plans address these issues			
Result 2.2: Food supply is sufficient to maintain a stable	2.2.1 Improve fisheries regulations in Botswana e.g. mesh size	High	Medium	Fisheries and Wildlife Department or other appropriate agency in Botswana
or increasing population of Slaty Egrets	2.2.2 Enforce fisheries regulations in sites of importance for Slaty Egrets	High	Ongoing	Fisheries and Wildlife Departments or other appropriate agency in all range states
Sucy Egrous	Importance for Stary Egicts			Zimbabwe Parks and Wildlife Management Authority
	2.2.3 Involve local community groups in the	High	Short/Ongoing	Wildlife Departments or other appropriate

Action	Priority	Time Scale	Lead organization
conservation of key sites through support			agency and Conservation NGOs
3.1.1 Seasonally exclude boat traffic from	Essential	Ongoing	Wildlife Departments or other appropriate
			agency
	Essential	Ongoing	Wildlife Departments or other appropriate
boat traffic and low-flying aircraft and helicopters			agency
3.1.3 Better enforce civil aviation	Essential	Ongoing	Wildlife Departments or other appropriate
regulations			agency
3.1.4 Raise awareness among tour operators on the impacts of disturbance	Essential	Ongoing	Wildlife Departments or other appropriate agency
3.1.5 Raise awareness among fishermen and	Essential	Ongoing	Wildlife Departments or other appropriate
			agency
disturbance			
ant gaps in knowledge			
4.1.1 Convene a Technical Working Group	Essential	Immediate	Coordinator of the Slaty Egret International
(TWG)			Working Group
4.1.2 Encourage setting up of National Slaty Egret Working Groups in all range states	Essential	Short/Ongoing	Governments, NGOs, Academic Institutions
4.1.3 Develop an international strategy and	Essential	Immediate	Technical Working Group
work plan			
			Governments, NGOs, Academic Institutions
	High		Authors and Technical Working Group of
surveys			SEIWG
	High	Ongoing	Research institutions, Government agencies
C	Feential	Immediate and	Technical Working Group Governments,
• •	Lascillai		NGOs, Academic Institutions
4.2.2 Publish and disseminate results of the	High		Authors and TWG
	and expansion of local conservation groups, e.g. Site Support Groups and their activities at all breeding colonies 3.1.1 Seasonally exclude boat traffic from close to breeding colonies 3.1.2 Raise awareness of the issues from coat traffic and low-flying aircraft and helicopters 3.1.3 Better enforce civil aviation regulations 3.1.4 Raise awareness among tour operators on the impacts of disturbance 3.1.5 Raise awareness among fishermen and local village people on impacts of disturbance 1.1.1 Convene a Technical Working Group (TWG) 4.1.2 Encourage setting up of National Slaty Egret Working Groups in all range states 4.1.3 Develop an international strategy and work plan 4.1.4 Implement the strategy and work plan 4.1.5 Publish and disseminate results of the surveys 4.1.6 Initiate/strengthen waterbird databases in range states and ensure that the Slaty Egret is included 4.2.1 Develop and implement a research project	and expansion of local conservation groups, e.g. Site Support Groups and their activities at all breeding colonies 3.1.1 Seasonally exclude boat traffic from close to breeding colonies 3.1.2 Raise awareness of the issues from coat traffic and low-flying aircraft and nelicopters 3.1.3 Better enforce civil aviation regulations 3.1.4 Raise awareness among tour operators on the impacts of disturbance 3.1.5 Raise awareness among fishermen and local village people on impacts of disturbance at gaps in knowledge 4.1.1 Convene a Technical Working Group (TWG) 4.1.2 Encourage setting up of National Slaty (Essential Essential Working Groups in all range states) 4.1.3 Develop an international strategy and work plan 4.1.4 Implement the strategy and work plan 4.1.5 Publish and disseminate results of the surveys 4.1.6 Initiate/strengthen waterbird databases in range states and ensure that the Slaty (Egret is included) 4.2.1 Develop and implement a research project	and expansion of local conservation groups, e.g. Site Support Groups and their activities at all breeding colonies 3.1.1 Seasonally exclude boat traffic from close to breeding colonies 3.1.2 Raise awareness of the issues from color traffic and low-flying aircraft and delicopters 3.1.3 Better enforce civil aviation Essential Ongoing contraffic and low-flying aircraft and delicopters 3.1.4 Raise awareness among tour operators contraffic and siturbance Essential Ongoing contraffications 3.1.5 Raise awareness among fishermen and color disturbance Essential Ongoing contraffications Essential Ongoing contraffications Essential Ongoing contraffications Essential Enmediate Work plan Essential Essential Essential Essential Essential Enmediate Essential Enmediate Essential Essent

Result	Action	Priority	Time Scale	Lead organization
range state are established	surveys		available	
with a focus on identifying				
all breeding localities and				
monitoring these regularly				
Result 4.3: The species'	4.3.1 Develop and implement a research	High	Short	TWG, SEIWG Coordinator, NGOs,
movement patterns are	project			Governments, Academic Institutions
determined through the use	4.3.2 Publish and disseminate results	High	As results become	Authors and TWG
of remote tracking			available	
Result 4.4: The species'	4.4.1 Develop and implement a research	High	Short	TWG, SEIWG Coordinator, NGOs,
breeding biology is described	project			Governments, Academic Institutions
more fully through intensive	4.4.2 Publish and disseminate results	High	As results become	Authors and TWG
field studies			available	
Result 4.5: Age-specific	4.5.1 Develop and implement a research	High	Short	TWG, SEIWG Coordinator, NGOs,
survival rates are established	project			Governments, Academic Institutions
through intensive field	4.5.2 Publish and disseminate results	High	As results become	Authors and TWG
studies			available	
Result 4.6: The species'	4.6.1 Develop and implement a research	High	Short/ongoing	TWG, SEIWG Coordinator, NGOs,
critical threats are	project			Governments, Academic Institutions
determined through scientific	4.6.2 Publish and disseminate results	High	As results become	Authors and TWG
research			available	

¹OKACOM – The Permanent Okavango Basin River Water Commission – was set up in 1994 when an agreement was signed by three member states – Angola, Botswana and Namibia – to promote coordinated and environmentally sustainable regulation of water resources development, whilst addressing the legitimate social and economic needs of each riparian state. A Secretariat provides administrative, financial and general secretarial services to OKACOM. A newsletter – *Okaflow* – is disseminated to interested parties.

²ZAMCOM – Zambezi Watercourse Commission (intergovernmental organisation) – agreement to set up ZAMCOM was agreed in July 2004 in Kasane, Botswana. Four countries have ratified; six of eight countries must sign up before the Commission comes into force. ZAMCOM's main objective is to promote equitable and reasonable utilization of water resources of the Zambezi watercourse and ensure efficient management of resources and sustainable development.

5. References and the Most Relevant Literature

Anonymous. 1981. Breeding Records. Babbler 2: 27-28.

Anonymous. 1985. Breeding Records. Babbler 10: 45-50.

Aspinwall, D. R. 1989. Movement Analysis Charts (MAC). Comments on Slaty Egret. Zambian Ornithological Society Newsletter 19 (8): 130-135.

Atkinson, G. A new Slaty Egret breeding colony. Babbler 43: 49.

Beel, C. 1992. Species new to the Angolan list. Zambian Orn. Soc. Newsletter 22(1): 2.

Benson, C.W., Brooke, R.K. & Irwin, M.P.S. 1971. The Slaty Egret *Egretta vincaigula* is a good species. Bull. Brit. Orn. Club 91: 131.

Benson, C.W. 1982. Migrants in the Afrotropical region south of the equator. Ostrich 53 (1): 31-49.

BirdLife International. 2000. Threatened Birds of the World. Lynx Edicions and BirdLife International: Barcelona and Cambridge, United Kingdom.

BirdLife International. 2011. Species factsheet *Egretta vinaceigula*. Downloaded from http://www.birdlife.org on 19/07/2011.

Borello, W.D. & Borello, R. M. 1997. Birds of Botswana – An Annotated Bibliography, *1835-1995*. Russel Friedman Books, Halfway House, 1685 South Africa.

Brewster, C.A. 1991. Birds of the Gumare area, northwest Botswana. Babbler 21/22: 12-61.

Brewster, C.A. & Tyler, S.J. 1999. Summary of Category B Records. Babbler 35: 38-49.

Brewster, C.A. & Tyler, S.J. 2000a. Summary of Category B Records. Babbler 36: 25-33.

Brewster, C.A. & Tyler, S.J. 2000b. Summary of Category B Records. Babbler 37: 53-68.

Brewster, C.A. & Tyler, S.J. 2001. Summary of Category B records. Babbler 38: 35-46.

Brewster, C.A. & Tyler, S.J. 2002. Summary of Category B records. Babbler 41: 49-53.

Brewster, C.A. & Tyler, S.J. 2003. Summary of Category B Records. Babbler 42: 46-58.

Brown, L.H., Urban, E.K. & Newman, K. 1982. The Birds of Africa. Volume 1. Academic Press, London & New York.

Clancey, P.A. 1985. The Rare Birds of Southern Africa. Winchester Press, Johannesburg.

Collar, N.J. & Andrew, P. 1988. Birds to Watch – the ICBP World Checklist of Threatened Birds. ICBP Techn. Publ. 8. Cambridge, England.

Collar, N.J. & Stuart, S. N. 1985. The Birds of Africa and Related Islands. The ICBP/IUCN Red Data Book. Part 1. 3rd edition. ICBP & IUCN, Cambridge, England.

Collar, N.J., Crosby, M.J. & Stattersfield, A.J. 1994. Birds to Watch 2. The World List of Threatened Birds. BirdLife Conservation series No. 4. BirdLife International, Cambridge.

Dean W.R.J. 2000. The Birds of Angola. An annotated check-list. BOU Checklist No. 18. Tring: British Ornithologists Union.

Del Hoyo, J., Elliott, A. & Sargatal, J. (eds). 1992. Handbook of Birds of the World, Volume 1. Lynx Edicions, Barcelona.

Demey, R. 2003. Recent Reports. Bulletin of African Bird Club 10 (2): 129-141.

Diamond, A.W. & Filion, F.L. (eds). 1987. The Value of Birds. ICBP Techn. Pub. 6. Cambridge, England.

Dowsett, R.J. 1981. Breeding and other observations on the Slaty Egret *Egretta vinaceigula*. Bull. Brit. Orn. Club 101: 323-327.

Dowsett, R. J. 1993. A contribution to the distribution and taxonomy of Afrotropical and Malagasy birds. Ch. 1. Afrotropical avifaunas: annotated country checklists. Tauraco Res. Rep. 5:1-322.

Fothergill, A. 1982. British Undergraduate Expedition to the Okavango Delta – interesting sightings. Babbler 4: 7-10.

Fry, C. H., Hosken, J. H. & Skinner, D. 1986. Further observations on the breeding of Slaty Egret *Egretta vinaceigula* and Rufous-bellied Heron *Ardeola rufiventris*. Ostrich 57(1): 61-64.

Gaosafelwe, E.S., Hancock, P. & Madongo, M.H. 1997. A count of Marabou and Yellow-billed Storks breeding at Gadikwe, Xhobega and Xaxanaxa in Moremi Game Reserve during January 1987. Babbler 32: 26-28.

Ginn, P. 1974. Fish Eagle eating heron's eggs. Wagtail 13: 56.

Ginn, P.J., McIllerson, W.G. & Milstein, P. Le S. 1989. The complete book of southern African birds. Struik, Winchester, Cape Town.

Hancock, P., Mpofu, Z., Tyler, S.J. & Meyer, T. 2005. A baseline survey of the Slaty Egret in the Okavango Delta Ramsar site. A contribution to the Okavango Delta Management Plan.

- Harrison, J.A., Allan, D.G., Underhill, L.G., Herremans, M., Tree, A.J., Parker, V. & Brown, C.J. (eds). 1997. The atlas of southern African birds. Volume 1. Johannesburg, BirdLife South Africa.
- Hines, C.J.H. 1992. Observations on the Slaty Egret Egretta vinaceigula in northern Namibia. Ostrich 63: 118-122.
- **Irwin, M.P.S.** 1975. Adaptive morphology in the Black and Slaty Egrets Egretta ardesiaca and Egretta vinaceigula, and relationships within the genus Egretta (Aves: Ardeidae). Bonn. Zool. Beitr. 26:155-163.
- MacCallum, R.B. 1990. Slaty Egrets at Darwendale Dam. Honeyguide 36: 142.
- **Maclean, G.L.** 1985. Roberts' Birds of Southern Africa. 5th edition. Trustees of the John Voelcker Bird Book Fund, Cape Town.
- Maclean, I.M.D., Rehfisch, M.M., Delany, S. & Robinson, R.A. 2008. The effects of Climate Change on Migratory Waterbirds within the African-Eurasian Flyways. AEWA Technical Series No. 21. Bonn, Germany.
- Masterson, A.N.B. 1971. Three weeks in Botswana. Honeyguide 65: 11-18.
- **Matthews, N. & McQuaid, C.D.** 1983. The feeding ecology of the Slaty Egret (Egretta vinaceigula). Afr. J. Ecol. 21: 235-240.
- Milewski, A.V. 1976. Feeding ecology of the Slaty Egret Egretta vinaceigula. Ostrich 47: 132-134.
- Norton, J., Stuart, S. & Johnson, T. (compilers). 1990. World Checklist of Threatened Birds. NCC, Berkshire, UK.
- **Parker, V.** 2001. Mozambique. In L.D.C. Fishpool & M. Evans eds. Important Bird Areas in Africa and associated islands: priority sites for conservation. Bird Conservation Series No. 11. BirdLife International, Cambridge, UK.
- Parker, V. 2010. On the status of Fulvous Duck and Slaty Egret in Mozambique. Ornithological Observations 1: 5-6.
- Penry, E.H. 1986. Threatened Birds of Botswana. Part 1: The major issues. Babbler 11: 6-8.
- Penry, H. 1994. Bird Atlas of Botswana.. University of Natal, Pietermaritzburg.
- Pinto, A. A. da R. 1983. Ornitologia de Angola. Vol. 1. Lisbon: Instituto de Investigação Científica Tropical.
- **Pryce, E., Tyler, S.J. & Tyler, L.** 2005. African Openbills *Anastomus lamelligerus* nesting in the Okavango Delta. Babbler 45: 54-55.
- Randall, R.D. 1988. Ardeidae roosting in the reed-bed at Xaxaba. Babbler 15: 31-32.
- Randall, R.D. 1990. Herons and egrets roosting at the Xaxaba reed-bed. Babbler 19: 14-15.
- Randall, R. 2001. Some breeding records from the Kasane and north Chobe areas. Babbler 39: 8-14.
- **Randall, R.D. & Herremans, M.** 1994. Breeding of the Slaty Egret Egretta vinaceigula along the Boro River, central Okavango (Botswana). Ostrich 65: 39-43.
- Rose, P.M. & Scott, D.A. 1994. Waterfowl Population Estimates. International Waterfowl Research Bureau (IWRB Spec. Publ. 29), Slimbridge, UK.
- **Simmons, R.E. & Brown, C. in prep.** Birds to Watch in Namibia: Red, Rare and endemic species. National Biodiversity Programme, Windhoek.
- Tarboton. W. 1996. Slaty Egret. First breeding record for South Africa. Africa-Birds & Birding 1: 8.
- Tyler, S.J. 2001. A Review of Waterbird Counts in Botswana, 1991-2000. Babbler Special Suppl. No. 1.
- **Tyler, S.J. 2003.** Day and roost counts of waterbirds in the Okavango Delta, January to March 2003. Babbler 42: 14-37.
- Tyler, S.J. & Hancock, P. 2006. Heronries in Botswana. Babbler 48:18-39.
- **Tyler, S.J., Tyler, L., Orchard, C. & Orchard, D.** 2002. A visit to Xakanaxa and Gadikwe 'heronries' in September 2001. Babbler 40: 18-22.
- **Tyler, S.J., Tyler, L. & Brewster, C.A. 2005.** The Chobe River counting waterbirds in an Important Bird Area. Babbler 45: 33-36.
- Vernon, C.J. 1971. Observations on Egretta vinaceigula. Bull. Brit. Orn. Club 91: 157-159.
- **Wetlands International 2002.** Waterbird Population Estimates Third edition. Wetlands International Global Series No. 12, Wageningen, The Netherlands.

ANNEX 1

Threats by Country:

Angola

- 1) Lack of knowledge of the species' occurrence, its distribution and its breeding status.
- 2) Increasing human population along Okavango headwaters.

Botswana

- 1) Limited knowledge of breeding status.
- 2) Limited knowledge of productivity and survival.
- 3) Fire destroying reed beds which are used as breeding and roost sites.
- 4) Disturbance at breeding colonies from human activities subsistence farming, gathering reeds, fishing, tourism, low-flying aircraft as well as from domestic stock and game.
- 5) Competition with other herons and egrets (?)
- 6) Use of insecticides for control of insect 'pests' such as Mosquitoes and Tsetse-flies might also adversely affect food availability.
- 7) Alien aquatic weeds, notably Salvinia molesta, may carpet water surface and restrict foraging.
- 8) Declining fish stocks due to heavy use of monofilament nets and over-fishing may reduce prey availability.

Namibia

- 1) Degradation of wetlands from agriculture.
- 2) Lack of integrated approach to the use of wetlands between Government agencies.
- 3) Disturbance.
- 4) Increasing human population and concentration of people along watercourses.
- 5) Use of insecticides for control of insect 'pests' such as Mosquitoes and Tsetse-flies might also adversely affect food availability. DDT is still used for spraying mosquitoes and washing out of containers into watercourses may cause problems.
- 6) Hunting pressure (?)

Zambia

- 1) Lack of knowledge of the species' occurrence, its distribution and its breeding status.
- 2) Lack of integrated approach to the use of wetlands between Government agencies.
- 3) Use of insecticides for control of insect 'pests' such as Mosquitoes and Tsetse-flies might also adversely affect food availability.
- 4) Alien aquatic vegetation.

Zimbabwe

- 1) Lack of local community awareness.
- 2) Lack of knowledge of the species' occurrence, abundance, spatial and temporal distribution, including breeding status.
- 3) Lack of Species Management Plan.
- 4) Use of insecticides for control of insect 'pests' such as Mosquitoes and possible adverse effect on food availability.

- 5) Pesticide pollution *Quelea* control.
- 6) Eutrophication especially in the Manyame.
- 7) Catchment affecting prey availability and ecosystem productivity.
- 8) Alien aquatic vegetation.
- 9) Drainage of vleis and other wetlands for agriculture.
- 10) Over fishing.
- 11) Competition for tourism developments along the shores of lakes and river frontages.
- 12) Veld fires.
- 13) Habitat destruction as a result of high elephant population densities in North West Matabeleland leading to the destruction of roosting sites.

N.B. Climate change will affect all range states

ANNEX 2

Breeding Sites:

a) **Breeding sites in Botswana**

Slaty Egrets in Botswana usually nest in small colonies sometimes with other herons or egrets (Ardeidae) such as Rufous-bellied Herons (Ardeola rufiventris) or Little Egret (Egretta garzetta). The large breeding colony discovered by Tim Liversedge (see below) appears to be exceptional. Until 2000 only three breeding sites were known in the Okavango Delta and one in the Chobe system. Since then Slaty Egrets have been found breeding at seven other sites in the Delta. Breeding occurs between March and August in years of high floods and after good rains.

- 1. Xakanaxa Lediba This is a site known from June 1975 when Dowsett (1981) noted one nesting pair in Water Figs (*Ficus verruculosa*). Then 11 nests were reported in March 1985 (Anon 1985, Fry et al. 1986). In October 2005 there were six pairs in Water Figs at this lagoon (P. Hancock, pers. comm.).
- 2. Boro River near Baboon Camp 50-60 pairs of Slaty Egrets bred in reed-beds in 1988, 1989 and 1992 (Randall & Herremans 1994).
- 3. Top of the Boro system in reed-beds in early 1990s 500 pairs (T. Liversedge, pers.comm.).
- 4. Jao Palm Island Atkinson (2003) found breeding birds in a palm (*Phoenix reclinata*) thicket in June-August 2003, in 2004 and birds were again seen by P. Hancock in 2006.
- 5. Near Maya Pan, Fourth Bridge in June 2000, near Maya Pan in the Xakanaxa region of Moremi Game Reserve, Reed (2006) noted at least four pairs of Slaty Egret busy constructing nests in a dense thicket of Candle-pod Acacia (Acacia hebeclada). These trees were in an open flood plain that covered approximately 2 ha. This area had flooded historically but not in the 1980s or 1990s; only the very heavy rains and high floods of 2000 (and 2006 and 2009) filled this floodplain again.
- 6. Xini Lediba, Moremi Game Reserve several pairs nested in a reed-bed in winter 2004 and again in May 2006 (Mark Muller, pers. comm.).
- 7. Qagha Island between Xigera and Mombo more than 30 pairs nested on five palm islands at three sites in March/April 2006.
- 8. Reed-bed 2km north of Eagle Island Camp in the Boro floodplain at least two pairs were nesting in April 2006 and 6-10 pairs in May 2006 (P.Hancock & Ken Oake); also September 2009.
- 9. Xou Lediba area seen from microlight in May 2006 (Mark Muller & Brian Bridges, pers. comm.). Unknown number of pairs
- 10. Kasane Rapids Randall (2001) found three to four pairs breeding in reeds by the Chobe River in June 1996 and five or six pairs in 1997.
- 11. Near Pom Pom airstrip in Ngamiland 30 near Xoranna Camp occupied by Slaty Egrets and Rufous-bellied Herons in 2010.

A twelfth possible breeding site is currently under investigation (July 2011).

b) Breeding sites in Namibia and South Africa

In Namibia the only known breeding sites were in *Acacia kirkii* trees in an indundated area in the Tsumkwe area of the Nyae Pans system in northern Namibia. There were 12 nests in 1989 and five in 1994. In South Africa the only recent record is of a pair building a nest in a mixed egret colony at Nylsvlei Nature Reserve. This nest had two eggs in March 1996, but both the nest and eggs later disappeared.

c) Breeding biology

The nest is typical of small herons, being a platform constructed of sticks (30-40 cm in diameter and 10 cm deep) with no lining of reeds and measuring 30-40 cm in width and 10-15 cm in depth. The clutch is two to three eggs of a pale blue-green colour and incubation is by both sexes as in all Ardeids (Fry et al. 1986, Hines 1992, del Hoyo et al. 1992). Of 11 nests in Moremi Game Reserve in 1985, eight contained two eggs, one had three eggs, one two chicks and the last nest had an egg and a chick. Eggs in Namibia measured 40.2-45.9 x 29.5-32.6 mm; the mean weight of 25 eggs in Namibia was 23.2 g with a range of 21-25 g (Hines 1992). Little is known of the incubation length, but it is 14-20 days in small bitterns and 18-30 days in larger species (del Hoyo et al. 1992). Hines (1992) found an incubation length of about 24 days at one nest and noted that with other small herons it was up to 27 days. Hatching is asynchronous because birds begin incubation from the first or second egg. Chicks have blackish down but are paler below. As in all herons, egrets and bitterns, both sexes feed and guard the chicks; one adult always guards the nest with chicks whilst the other is away foraging. The fledging period is 25-30 days in small bitterns (maximum of 12-13 weeks in large *Ardea* herons), but chicks often leave the nest and wander about in the tree canopy or in reeds when half-fledged. It is not known at what age the egrets first breed, but in small herons this is usually when they reach the age of one year.

ANNEX 3

Important Sites in each Range State where Slaty Egrets occur

Country	Main site	На	IBA/ RAMSAR	Protected status	
Angola	Cuando/Cubango	-	None	No protection	
Angola	Cuito-Cubango floodplains	-	None	No protection	
Botswana	Okavango Delta	1,800,000	IBA; Ramsar site	Part (ca. 30%) protected in Moremi Game Reserve; Wildlife Management Areas cover much of remainder (60%)	
Botswana	Chobe/Linyanti floodplain	ca. 20,000	IBA	Part protected by Chobe National Park (on southern side of river)	
Botswana	Lake Ngami	25,000-35,000	IBA; within Okavango Delta Ramsar site	Wildlife Management Area	
Namibia	Nyae Nyae Pans System	120,000	IBA	No protection other than communal conservancies	
Namibia	Okavango River/Bwabwata National Park, NE Namibia	24,462	IBA	Partially protected by Bwabwata NP (637,363 ha); this includes the former Mahango Game Reserve to the west of the river, the old West Caprivi Game Park and some formerly unprotected land to the east	
Namibia	Eastern Caprivi wetlands	468,000	IBA	Partially protected by Mudumo NP (73,179 ha) and Mamili NP (34,582 ha) and Bwabwata NP to the west of the Kwando	
South Africa	Nylsvley Nature Reserve in the Nyl floodplain	16,000	Ramsar site since 1998	Nature Reserve is 3,985 ha	
South Africa	Ndumu Game Reserve, Gauteng	12,420	Ramsar site since 1997	Proclaimed in 1939 as a Game Reserve	
South Africa	Blesbokspruit drainage including Marievale Bird Sanctuary	1,858	Ramsar site since 1986	Part-protected	
South Africa	Pienaars River floodplain	ca. 2,700	N/A	Unprotected	
Zambia	Simungoma, west Zambia; Zambezi floodplain	100,000	IBA	Woodland away from Zambezi floodplain protected as National Forest Reserve	
Zambia	Bangweulu Swamps	1,284,000	IBA	The IBA is 40% of wetland area of Bangweulu basin. Part is Chikuni Game Management area which is a Ramsar site of	

Country	Main site	На	IBA/ RAMSAR	Protected status	
				250,000 ha	
Zambia	Liuwa Plain National Park	366,000	IBA	=National Park	
Zambia	Kafue Flats	650,500	IBA; largely included in a Ramsar site of 600,500 ha	Comprises Kafue Flats Game Management Area (517,500 ha) and two National Parks – Lochinvar (41,000 ha) and Blue Lagoon (42,000 ha)	
Zambia	Kafue National Park	2,240,000	IBA	= National Park	
Zambia	Barotse floodplain	730,000	IBA	Within larger protected West Zambezi Game Management Area	
Zimbabwe	Kazungula Swamp in the west			Part of the range is unprotected but further downstream along the Zambezi River in the Victoria Falls area, the range is in a protected area, the Zambezi National Park, a World Heritage Site, The main site is now within a transfrontier conservation area	
Zimbabwe	Robert McIlwaine Recreational Park, includes Lake Chivero on the Manyame River and Lake Manyame near Harare	6,180	IBA	Protected under the Parks and Wildlife Act, but much poaching is occurring Chapter 20:14, the areas are within recreational parks, a category of protected areas.	
Zimbabwe	Kazuma Pan	31,300		The Kazuma pan is wetlands in North West Zimbabwe within the Hwange National Park, the largest protected area in Zimbabwe	
Zimbabwe	Ngamo Pan			The Ngamo Pan is in a communal area close to the Hwange National Park	
Zimbabwe	Mid-Zambezi Valley	682,500		Protected Areas including Mana Pools National Park, a Biosphere Reserve and World Heritage Site constitute the range and habitat of the species	
Zimbabwe	Several Private Dams (Zimbabwe constitutes one of the countries with artificial dam infrastructure and potential habitat for the Slaty Egret)	Dam sizes vary		Protected under the Environmental Management Act	

UNEP/AEWA Secretariat UN Campus Platz der Vereinten Nationen 1 53113 Bonn Germany

Tel.: +49 (0)228 815 2413 Fax: +49 (0)228 815 2450 aewa@unep.de

www.unep-aewa.org